
## Pier 5 Redevelopment

Charlestown Navy Yard



Nick Dart & Sarah Sibley Dr. Anamarija Frankic





Source: history.navy.mil

## **Current Conditions**



## Redevelopment Problems

- Has not been touched since 1971
- Stringent zoning laws and other regulations make development difficult
- Very high cost for removal & rebuilding



Source: wordpress.org




## **Promoting Awareness**

- From afar, Pier does not seem as bad as it is
- Organizing events to gain attention
- Public awareness = public funding

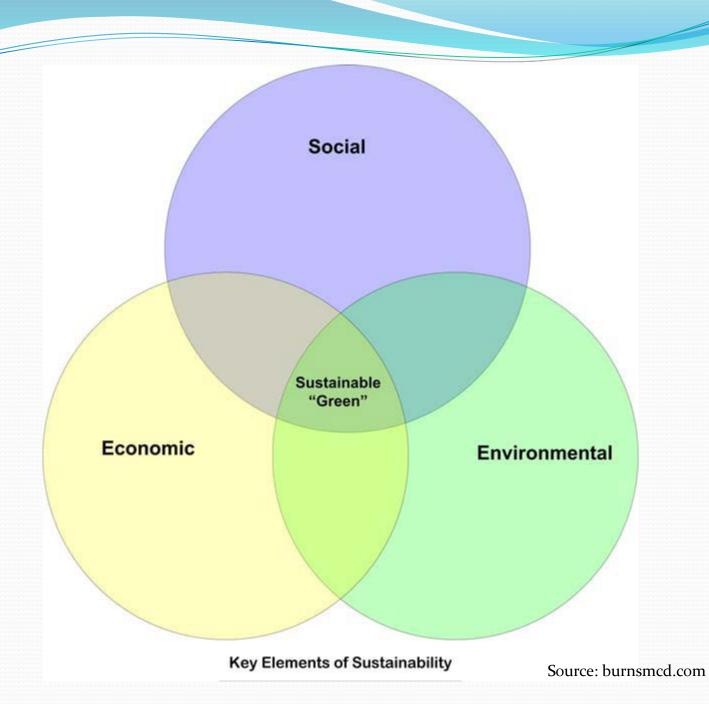






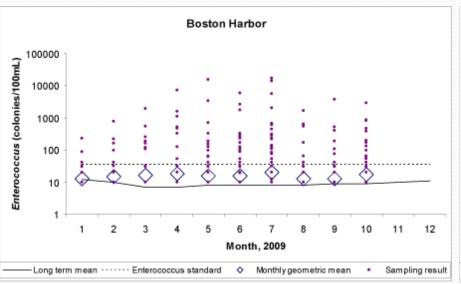


Source: Westpier.co.uk

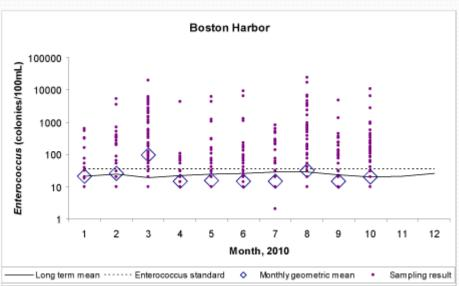


### **Boston Harbor Contaminants**

2009

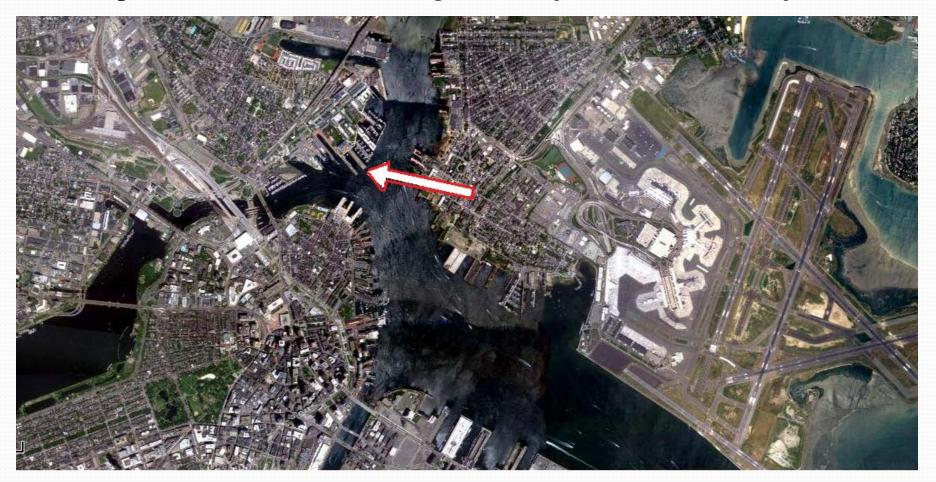


2010




• (Source: mwra.state.ma.us)

CSO drainage and runoff from Charles, Neponset & Mystic River flow directly into harbor




Source: Google Maps



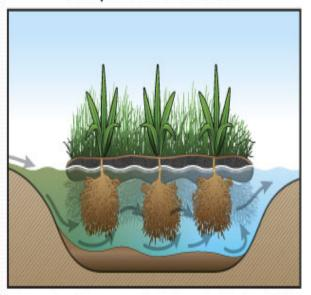


# Floating wetland in Communipaw Cove, New York Harbor

Source: Cooper.edu

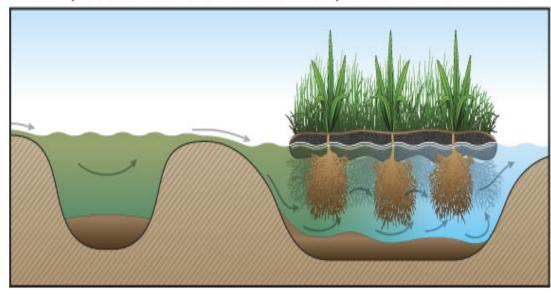


#### Host pond with FTW Island



The two key factors to mimicking the Wetland Effect are circulation and surface area, both of which are eco-orchestrated with BioHaven FTWs.

#### Host pond with FTW Island connected to an optional Sedimentation Basin



OPTIONAL SEDIMENTATION BASIN (coarse sediment removal)

FLOATING TREATMENT WETLAND (removal of fine particulates, metals, denitrification)

Source:(floatingislandinternational.com)

## **Wet-Lab Implementation**

- Allows for consistent monitoring of contamination levels
- Promotes educational opportunity and community awareness
- "Green"
   Technology
   utilized for
   environment &
   to reduce costs



## Clean Harbors!



## Work Cited

"BioHaven® Technology « Floating Island International."

Floating Island International. Web. 13 Dec. 2011.

<a href="http://www.floatingislandinternational.com/products/biohaven-technology/">http://www.floatingislandinternational.com/products/biohaven-technology/</a>.

"Boston Harbor." *Google Maps*. Web. 13 Dec. 2011. <a href="http://maps.google.com/maps?hl=en">http://maps.google.com/maps?hl=en</a>.

"Burns & McDonnell." *Burns & McDonnell- Green Demolition*. Web. 12 Dec. 2011. <a href="http://www.burnsmcd.com/BenchMark">http://www.burnsmcd.com/BenchMark</a>.

"Galleries | West Pier Trust." *The West Pier Trust*. Web. 13 Dec. 2011. <http://www.westpier.co.uk/gallery/>.

"MWRA's Boston Harbor and Massachusetts Bay Page." *MWRA - Home*. Web. 13 Dec. 2011. <a href="http://www.mwra.state.ma.us/harbor/html/bhrecov.htm">http://www.mwra.state.ma.us/harbor/html/bhrecov.htm</a>.

Naval History and Heritage Command. Web. 12 Dec. 2011. <a href="http://www.history.navy.mil/">http://www.history.navy.mil/>.</a>

Pier 5 History." *Http://www.dd793.org/*. Web. 10 Dec. 2011.

## Acknowledgments

- Anamarija Frankic
- Ivey St. John
- Peter Davidhoff

Boston Waterfront Coalition